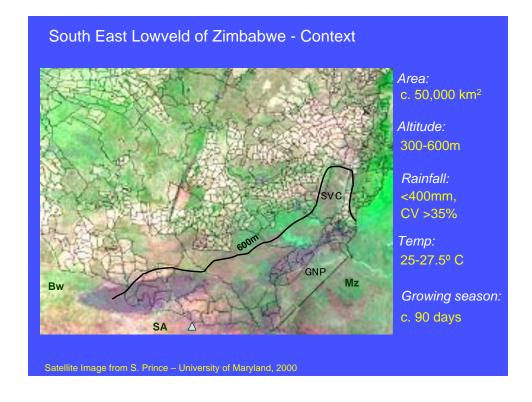
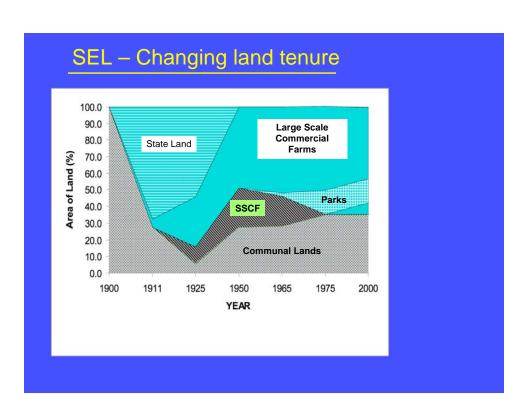
Research & Development Activities In the South East Lowveld of Zimbabwe

David Cumming

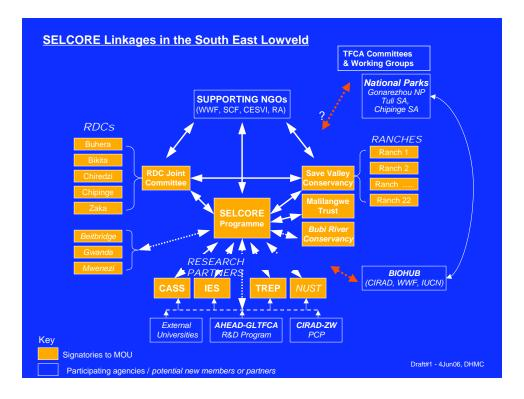




Land tenure in SE Lowveld - 2000 (~ 43,000 km²)

Land category	<u>% of</u>	Area	People/km ²
Communal Land		35	11 - 52
Large-scale C. Farms - irrigation		<0.01	
?			
	Cattle ranches	16 ?	< 3
1	Wildlife + cattle	9	< 3
	Conservancies	18	< 3
Small-scale Commercial Farms		1	<10?
Resettlement land		7	?
Parks &Wildlife Estate		14	<1

→ Wildlife use on c. 35%+ of the SEL



SELCORE - Key Objectives

- To foster an inter-disciplinary, participatory research and monitoring programme that will enhance landholders understanding of ecological and social systems in the SEL and thereby improve:
 - Adaptive management for the sustainable use of the region's natural resources
 - Policy frameworks for integrated management and conservation of natural resources
 - Resource management capacity, adaptability and resilience of linked social-ecological systems of the SEL,
- → In order to ultimately enhance the livelihoods and environmental security of people living in the SEL

SELCORE – Some Outputs

- Series of workshops exploring, natural resource management problems, needed research
- Examination of research needs in three main sectors (wildlife & tourism, agro-pastoral and large-scale irrigation) and the linkages between sectors
- Options for extension of wildlife based tourism across land tenure regimes through joint ventures & partnerships
- Options for the development of irrigation through linkages between large and small scale irrigators in Runde catchment (Proposal to EU)
- Review of past research on natural resources
- Preliminary analyses of resilience and adaptability in SEL

CESVI (with RDC & NPWMA) – Main Outputs

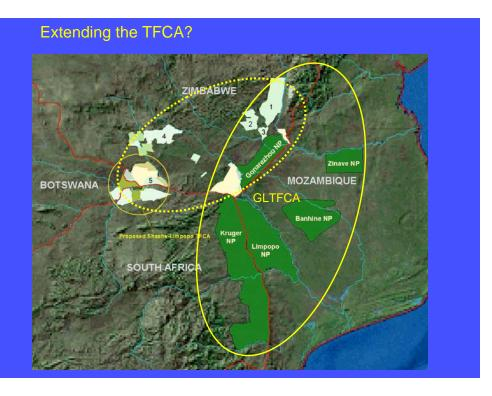
- GIS data base and mapping Maramani and Sengwe
- Biodiversity inventories and vegetation mapping
- Facilitating development of Sengwe Corridor
 - ✓ PRA and questionnaire surveys
 - ✓ Impact assessment of corridor
 - ✓ Resource management options
- Landuse options for Shashe-Limpopo TFCA
- Review of small-scale irrigation schemes
- Development of resource management trusts
- Review of past tourism plans and future options

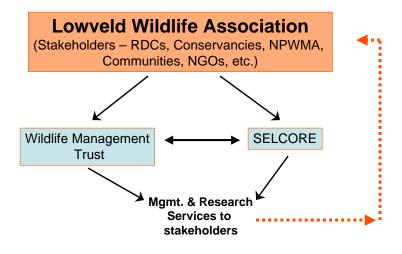
Other Agencies or Research Groups

- Veterinary Services BTB, FMD and Tsetse surveillance
- CASS Resettlement in Save, Campfire (Mahenye's)
- IES Institution building for resource management
- SCF Land holder monitoring and resource management
- WWF Rhinos and conservancies, landuse options
- IUCN Livelihoods in arid lands
- CESVI Transfrontier use of natural resources
- CIRAD support for PPCP, Chitsa, SEL planning and wildlife assessment with WWF & IUCN under BIOHUB
- AHEAD-GLTFCA Working Group program to address animal, human, and ecosystem health in the GLTFCA
- Shashe-Limpopo Predator Research Group

Other Agencies or Research Groups

- Malilangwe Trust Elephants and habitats, Archaeology, annual surveys,
- Save Conservancy Elephant management, wild dogs, landscape/vegetation mapping, landowner values in relation to habitat management, rhino monitoring, surveys, etc.
- Sugar Research Institute
- Shashe-Limpopo Predator Research Group





Chiredzi River Bublana Chiredzi River Areas currently designated for FMD - infected buffalo South Africa South Africa Chiredzi River Areas currently designated for FMD - infected buffalo and vaccinated zone