

Sango/Chicualacula

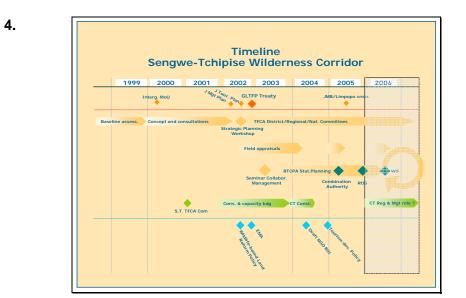
100

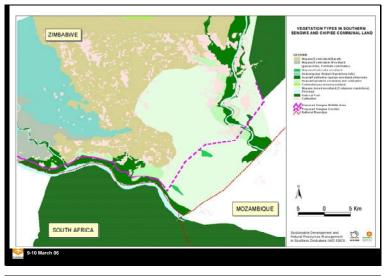
Coutada 16

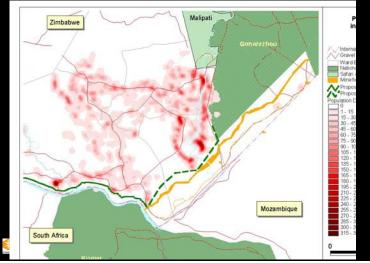
Kruger N.P.

South Africa

Pafuri







Objectives of the Local Plan

- To ensure compliance with international treaty obligations and the overall conservation objectives of the ${\sf GLTFP}$
- To enable a physical linkage in the form of a conservation corridor between the Gonarezhou National Park and the Kruger National Park to enable:
 - Wildlife habitats and movement between the two national parks Tourist flows and associated development linked to the corridor and overall development of the GLTFP Regional economic development

To provide opportunities for local communities to manage and derive benefits from the natural resources to be conserved in the proposed wilderness corridor.

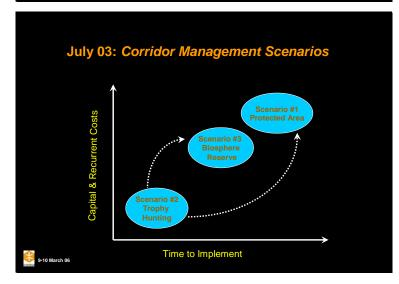
8.

윌 9-10 March 06

😂 9-10 March 06

PRA 2003: Management of the corridor

- Strong preference for local ownership and control of corridor resources
- Aim to minimise potential negative impacts and to enhance potential positive impacts

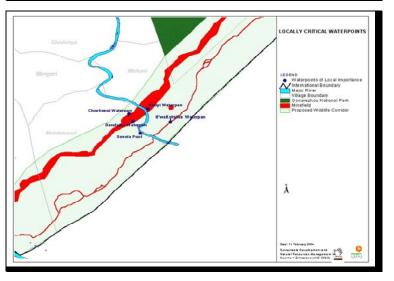


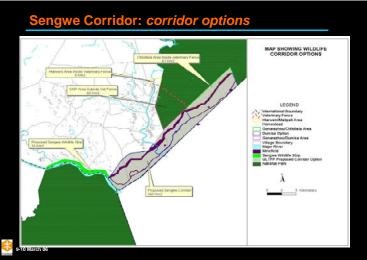
Water and agriculture



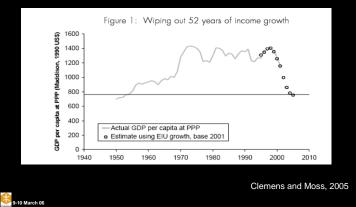
- Water for livestock in the Mwenezi floodplain (pans):
 Engline 2
- Fencing ?
 alternative water points need to be supplied outside the corridor area.
- Grazing for livestock in the Dumisa area /GNP:
 Fencing ?
- Unaccepable reduction in grazing area
 Animal diseases (FMD, tryps, TB)

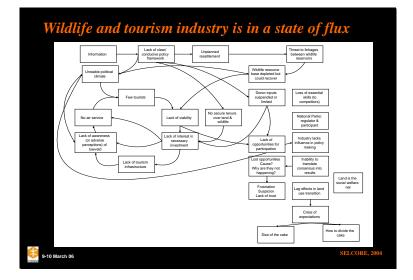


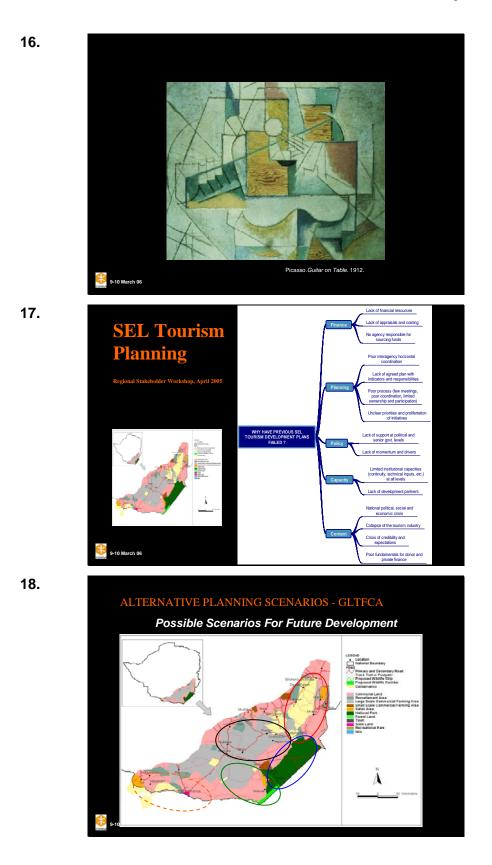


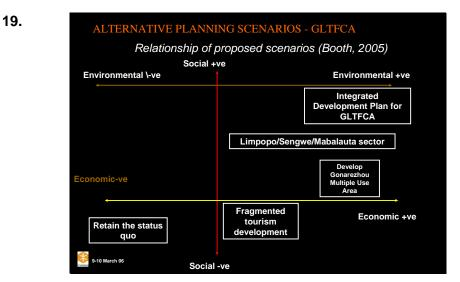


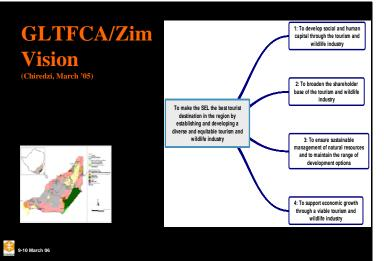












21.

STWC - livestock related issues

- Local cattle economy
- Cross-border economy
- Environmental constraints
- Diminishing technical services
- Potential boundary realignment
- Governance system
- Combined impact of GLTFP (scenarios ?) + disease control on
- resilience of agropastaoral system and local livelihood

. <u>12</u>



partnership

😂 9-10 March 06